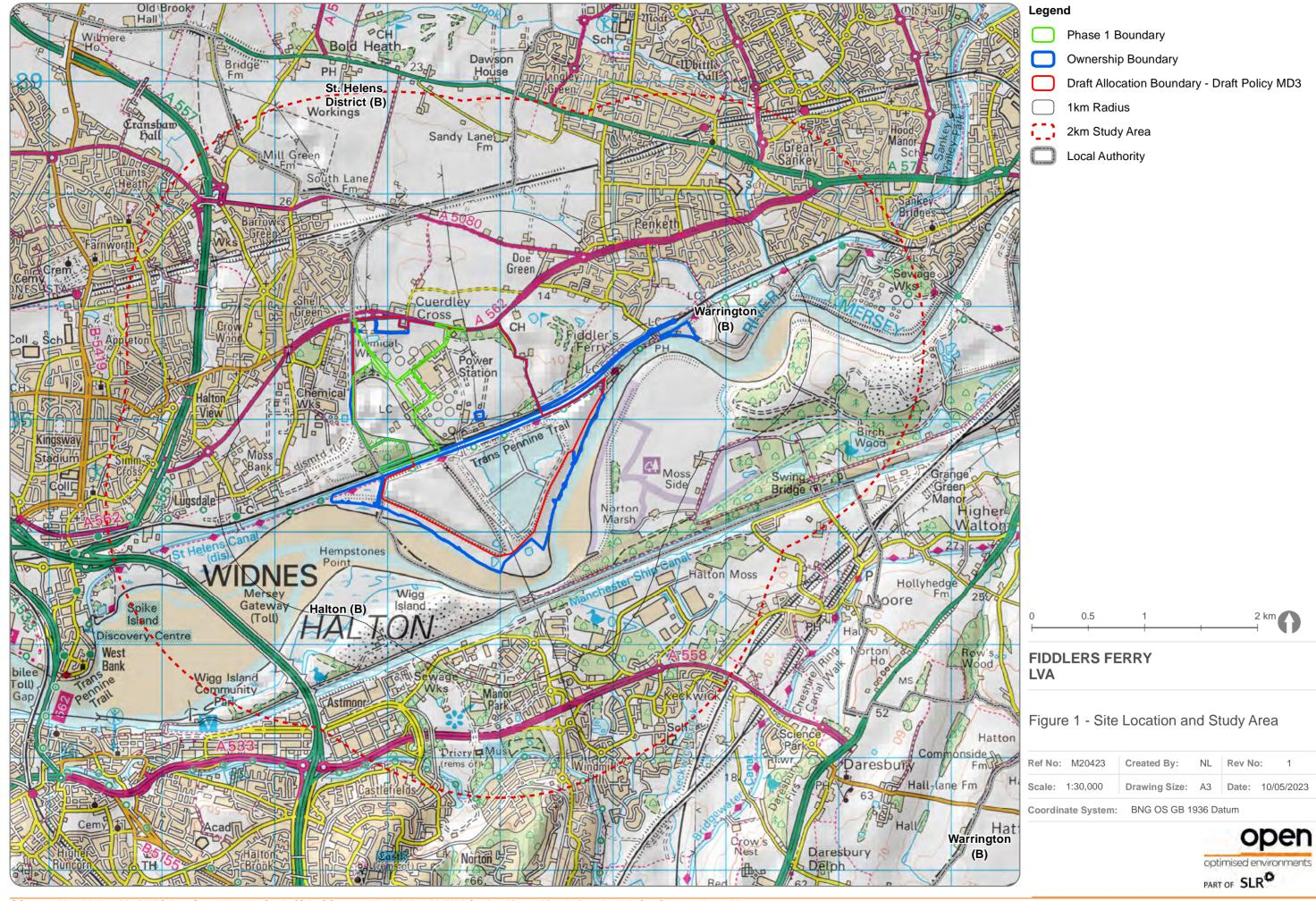
Former Fiddlers Ferry Power Station

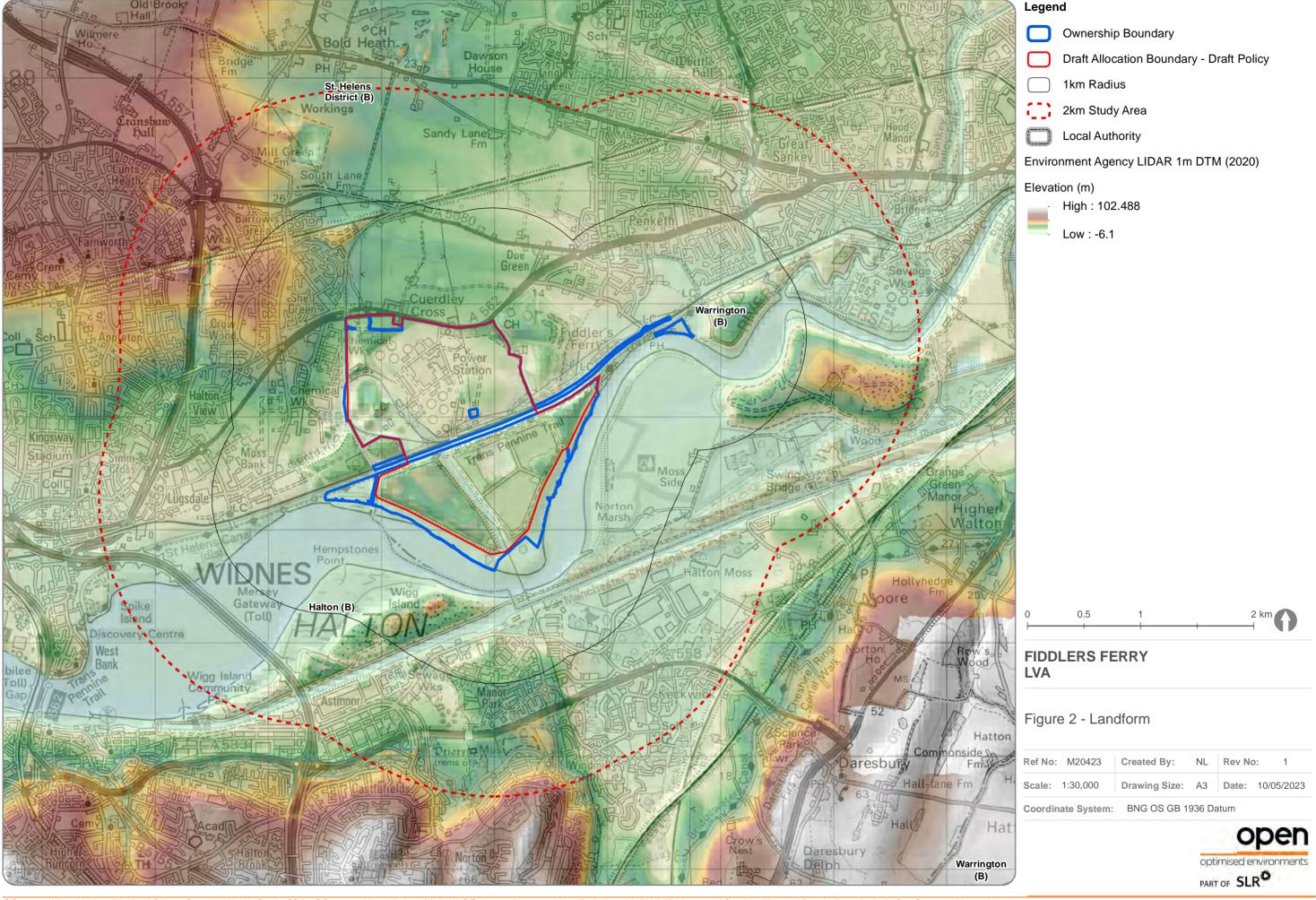
Landscape and Visual Appraisal Appendix 2: Figures

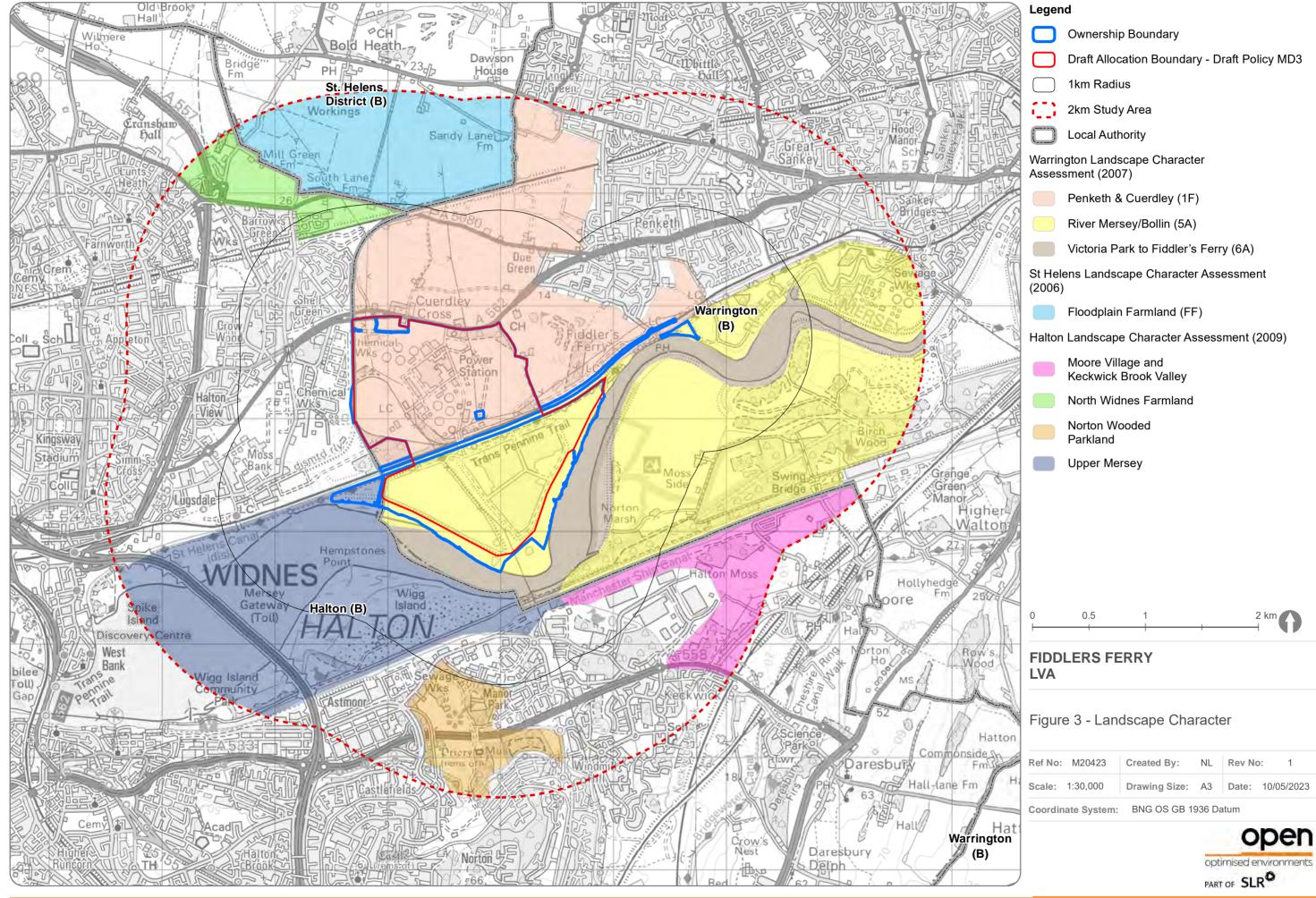
May 2023

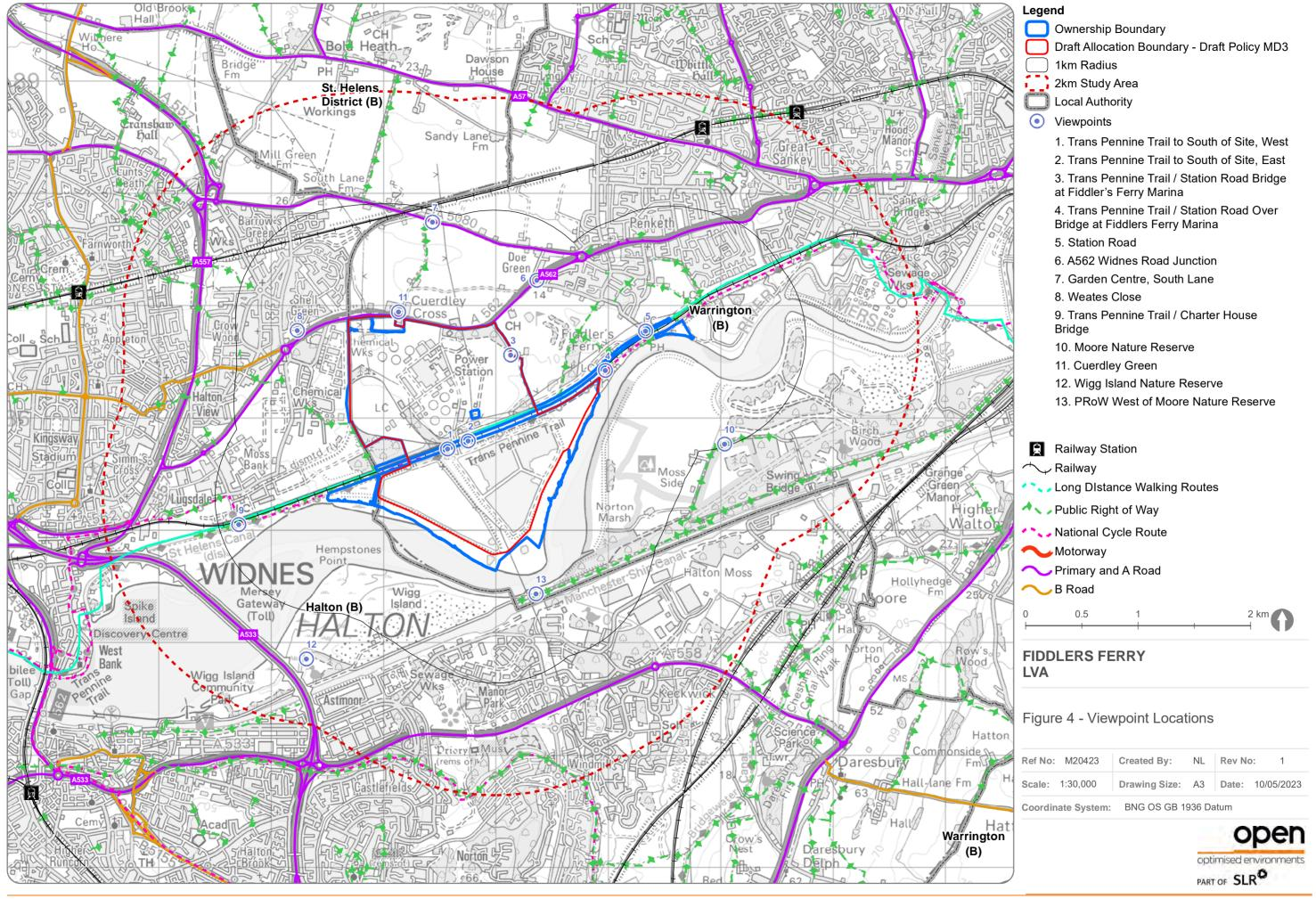
DRAFT

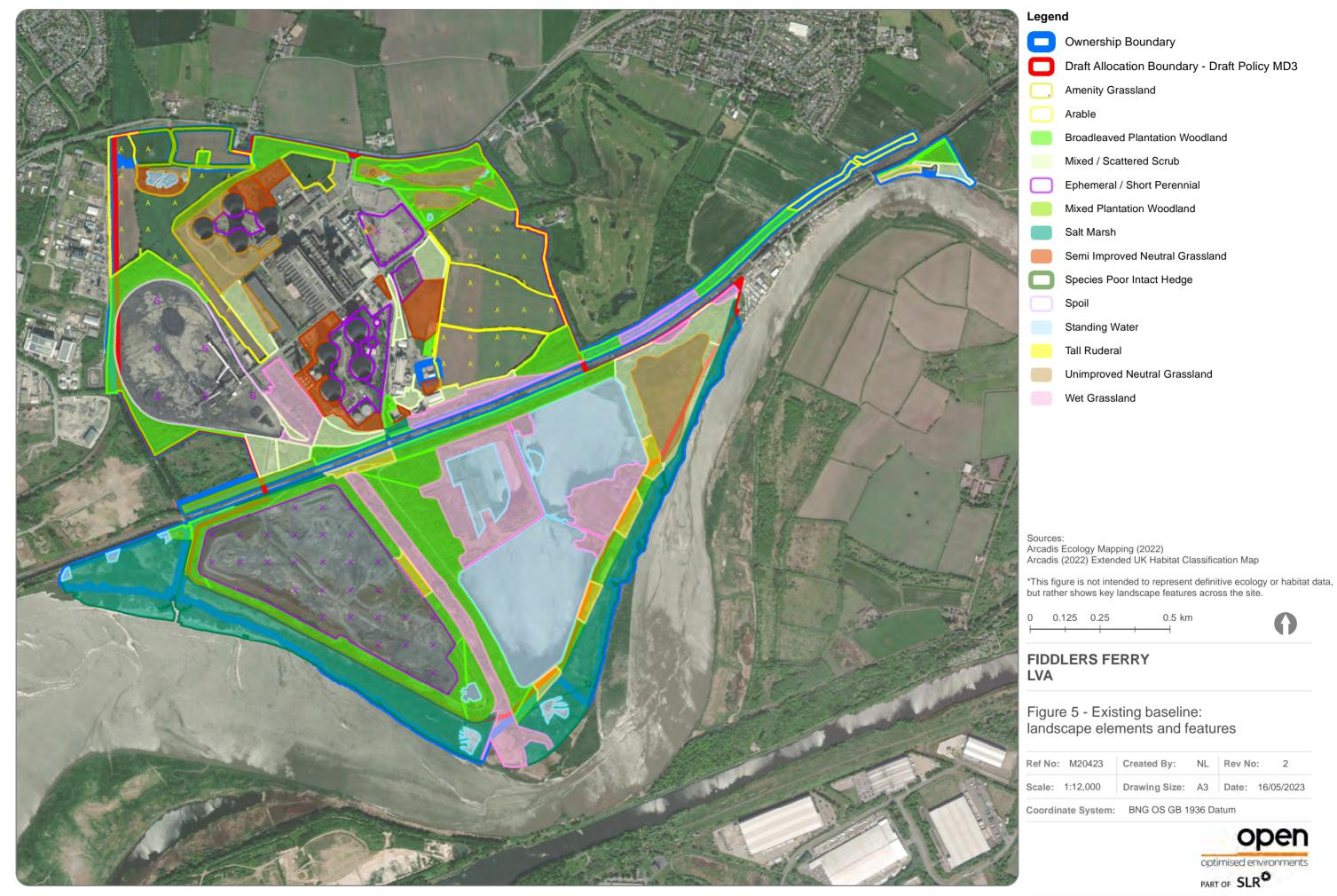


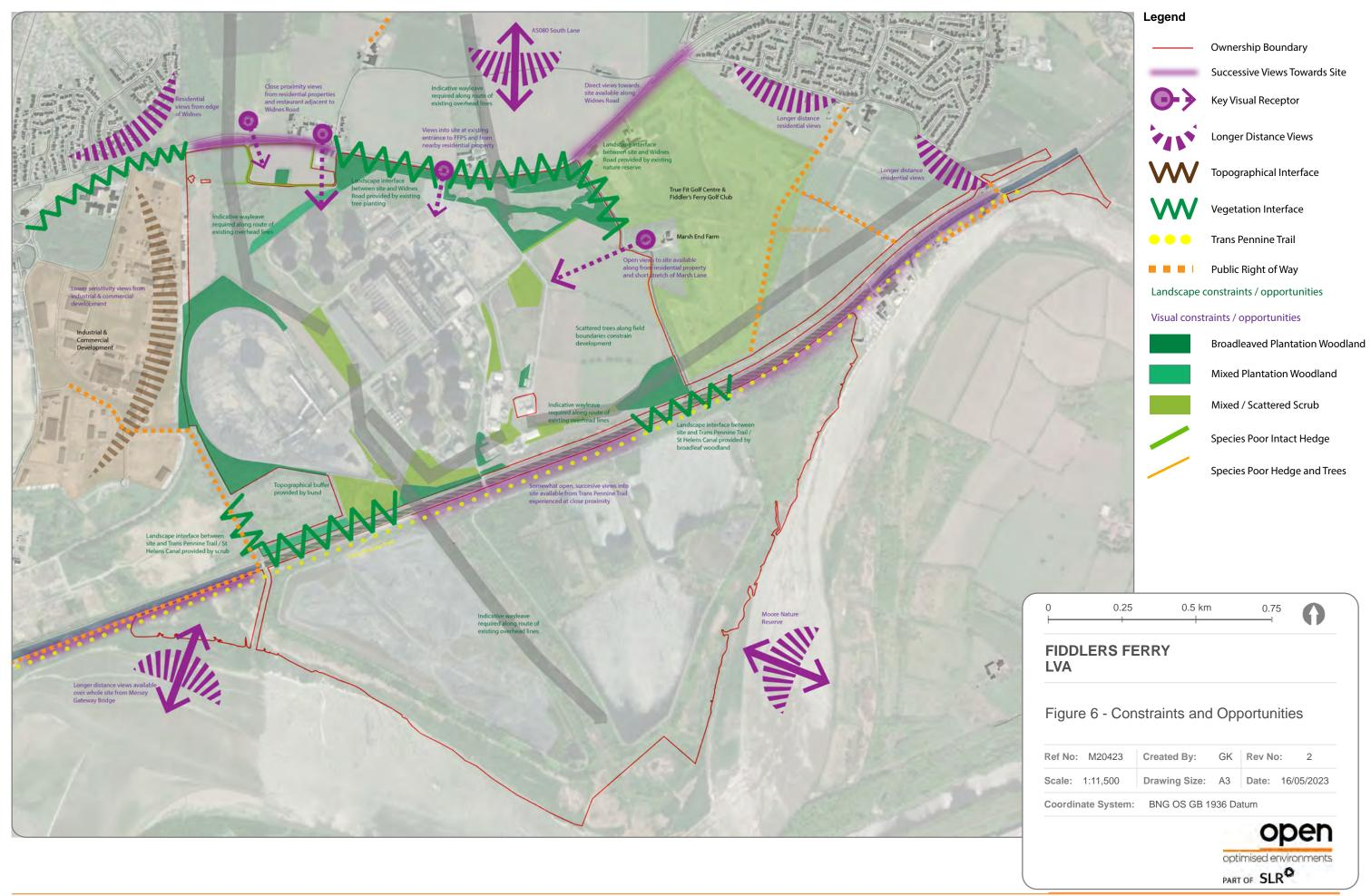

















OS reference: 354571 E 385726 N

Horizontal field of view:

90° (cylindrical projection)

Camera: Canon EOS 6D
Lens: EF50mm f/1.4 USM
Camera height: 1.5 m AGL
Date and time: 02/03/2023, 13:45

Figure: 7

Viewpoint 1: Trans Pennine Trail to South of Site,

West





OS reference: 354754 E 385798 N

Horizontal field of view:

90° (cylindrical projection)

Camera: Canon EOS 6D
Lens: EF50mm f/1.4 USM
Camera height: 1.5 m AGL
Date and time: 02/03/2023, 13:52

igure: 8

Viewpoint 2: Trans Pennine Trail to South of Site,

East





OS reference: 355131 E 386562 N Horizontal field of view: 90° (cylindrical projection)

Camera: Canon EOS 6D
Lens: EF50mm f/1.4 USM
Camera height: 1.5 m AGL
Date and time: 02/03/2023, 11:13

Figure: 9 Viewpoint 3: Marsh Lane



90° (cylindrical projection)

Brackets illustrate approximate horizontal extent of FF Development Area in view.

OS reference: 355972 E 386425 N Horizontal field of view:

Camera: Canon EOS 6D
Lens: EF50mm f/1.4 USM
Camera height: 1.5 m AGL
Date and time: 02/03/2023, 12:47

Viewpoint 4: Trans Pennine Trail / Station Road Bridge at Fiddler's Ferry Marina

Figure: 10



OS reference:

356331 E 386775 N

Horizontal field of view:

90° (cylindrical projection)


Canon EOS 6D Camera: EF50mm f/1.4 USM 1.5 m AGL

Camera height: Date and time: 02/03/2023, 14:33

Lens:

Figure: 11

Viewpoint 5: Station Road



OS reference: 355365 E 387227 N

Horizontal field of view:

90° (cylindrical projection)

Camera: Canon EOS 6D
Lens: EF50mm f/1.4 USM
Camera height: 1.5 m AGL

 Camera height:
 1.5 m AGL

 Date and time:
 02/03/2023, 11:39

Figure: 12

Viewpoint 6: A562 Widnes Road Junction



OS reference:

354435 E 387747 N

Horizontal field of view:

90° (cylindrical projection)

Camera: Canon EOS 6D
Lens: EF50mm f/1.4 USM
Camera height: 1.5 m AGL
Date and time: 02/03/2023, 12:05

Figure: 13

Viewpoint 7: Garden Centre, South Lane



OS reference: 353231 E 386782 N

Horizontal field of view:

90° (cylindrical projection)

Canon EOS 6D EF50mm f/1.4 USM

 Camera height:
 1.5 m AGL

 Date and time:
 02/03/2023, 10:28

Camera: Lens: Figure: 14

Viewpoint 8: Weates Close



OS reference: 352711 E 385053 N **Hori**

Horizontal field of view: 90° (cylindrical projection)

Camera: Canon EOS 6D
Lens: EF50mm f/1.4 USM
Camera height: 1.5 m AGL
Date and time: 02/03/2023, 15:12

Figure: 15
Viewpoint 9: Trans Pennine Trail / Charter House

Bridge



OS reference: 357033 E 385769 N Horizontal field of view:

90° (cylindrical projection)

Canon EOS 6D EF50mm f/1.4 USM

Lens: Camera height: Date and time: 1.5 m AGL 02/03/2023, 16:02

Camera:

Figure: 16

Viewpoint 10: Moore Nature Reserve



OS reference: 354132 E 386946 N Horizontal field of view:

90° (cylindrical projection)

Canon EOS M50 Camera: Lens:

EF-M18-150mm f/3.5-6.3 IS STM Camera height:

Figure: 17

Viewpoint 11: Cuerdley Green, Widnes

1.5 m AGL

Date and time: 25/03/2022, 17:53



Lens:

Camera height: Date and time:

Brackets illustrate approximate horizontal extent of FF Development Area in view.

OS reference: 353313 E 383858 N

383858 N Horizontal field of view:

90° (cylindrical projection)

Camera: Canon EOS M50


EF-M18-150mm f/3.5-6.3 IS STM 1.5 m AGL

25/03/2022, 16:02

Viewpoint 12: Wigg Island Nature Reserve

Figure: 18

Viewpoint photography provided by Arcadis.



OS reference: 356819 E 385420 N

Horizontal field of view:

90° (cylindrical projection)

Camera: Canon EOS 6D
Lens: EF50mm f/1.4 USM
Camera height: 1.5 m AGL
Date and time: 28/10/2022

Figure: 19

Viewpoint 13: PRoW West of Moore Nature

Reserve